Characteristics of low Health Link enrollment neighborhoods, Southern Nevada



December 15, 2016

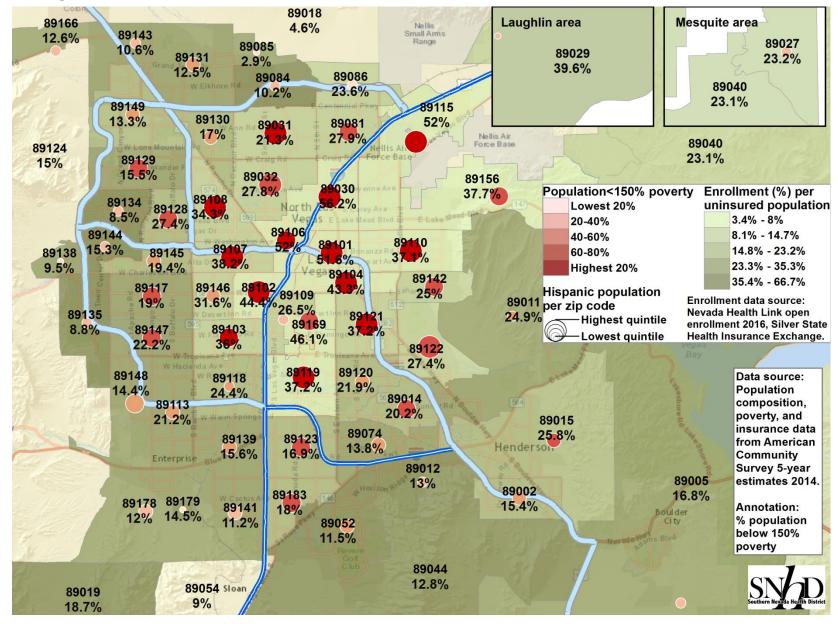
Map1-Zip codes were divided into fifths (quintiles) based on population per zip code below 150% poverty and Hispanic population per zip code, respectively. The gradients between the highest and lowest quintiles in population below 150% poverty were indicated by shades of the dots, and those in Hispanic concentration by size of the dots. Population characteristics were overlaid on enrollment per zip code. The number of Health Link enrollees was divided by uninsured population as a proxy indicator of enrollment rate. Higher enrollment corresponds to darker-shaded polygons.

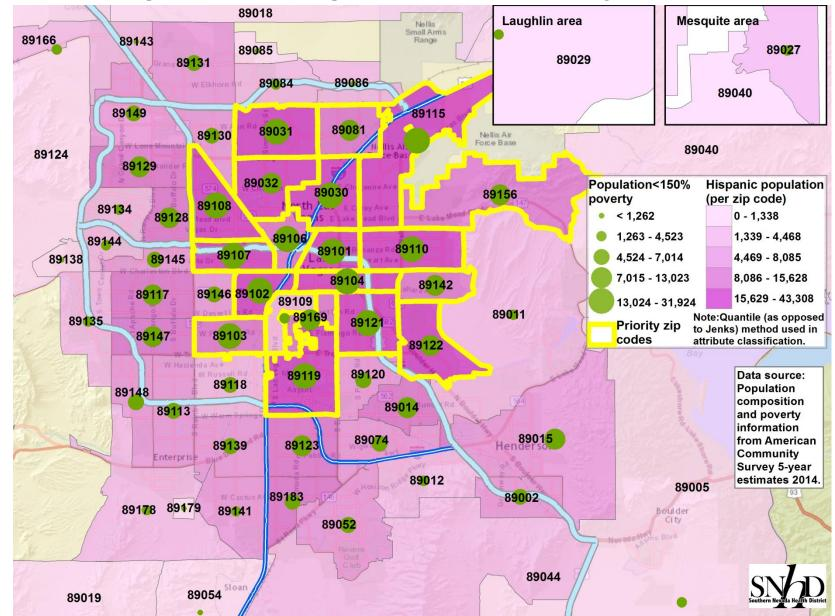
Map 2-Highlights priority zip codes based on Hispanic concentration, population below 150% poverty, and enrollment rate. If a zip code's Hispanic population size and population under 150% poverty placed it into the highest and next-highest quintiles, and its enrollment rate ranked in the lowest two quintiles, it is considered a priority zip code.

Map 3-Highlights priority zip codes based on non-Hispanic African American population concentration, population below 150% poverty, and enrollment rate. If a zip code's African American population size and population under 150% poverty placed it into the highest and next-highest quintiles, and its enrollment rate ranked in the lowest two quintiles, it is considered a priority zip code.

Map 4-Highlights priority zip codes based on non-Hispanic Asian/PI population concentration, population below 150% poverty, and enrollment rate. If a zip code's Asian/PI population size and population under 150% poverty placed it into the highest and next-highest quintiles, and its enrollment rate ranked in the lowest two quintiles, it is considered a priority zip code.

Map 1-Health Link enrollment per uninsured with Hispanic population and population<150% poverty overlay, Southern Nevada metro enlargement

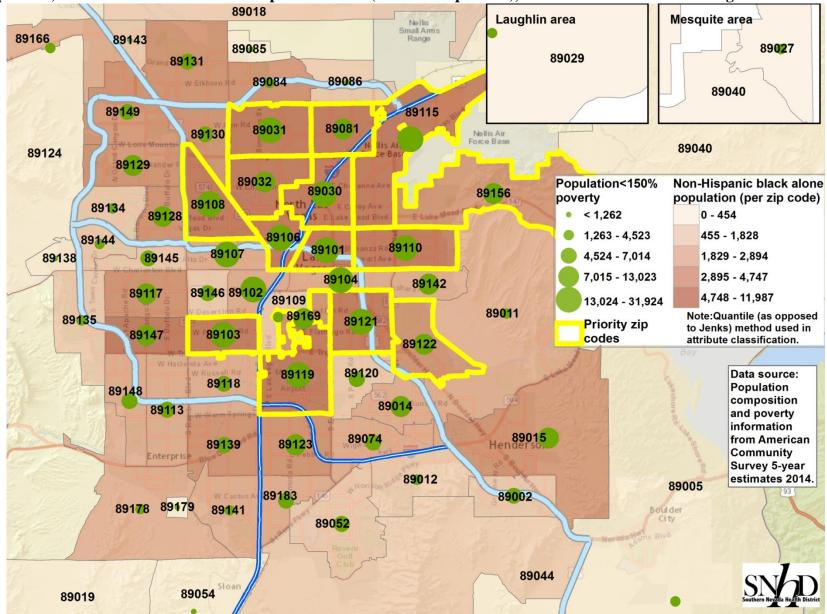


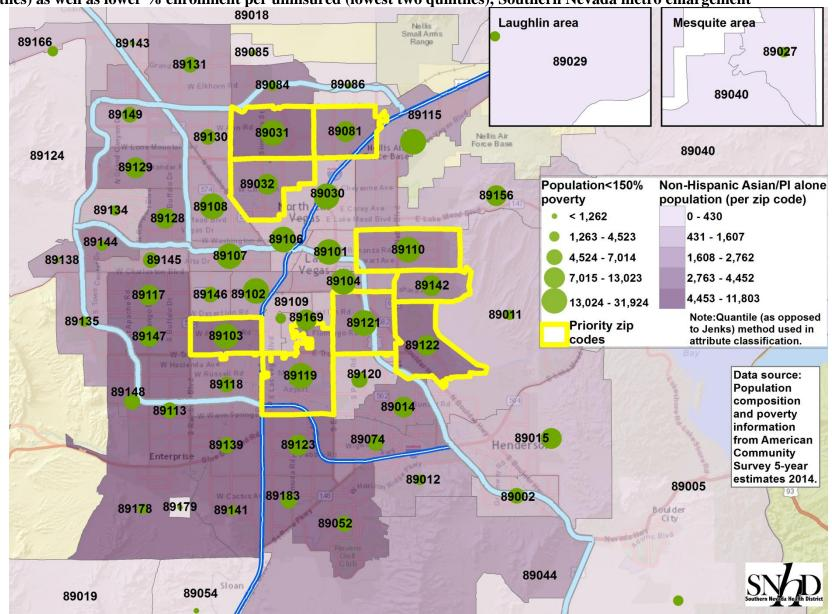


Map 2-Zip codes with larger Hispanic population size (highest two quintiles), population below 150% poverty (highest two quintiles), and lower % enrollment per uninsured (lowest two quintiles), Southern Nevada metro enlargement

Note: 89109 is not a priority zip code based on the inclusion criteria and thus not highlighted.

Map 3-Zip codes with larger African American population size (highest two quintiles) and population below 150% poverty (highest two quintiles) as well as lower % enrollment per uninsured (lowest two quintiles), Southern Nevada metro enlargement





Map 4-Zip codes with larger Asian/PI population size (highest two quintiles) and population below 150% poverty (highest two quintiles) as well as lower % enrollment per uninsured (lowest two quintiles), Southern Nevada metro enlargement